SPECIFICATIONS ACCESSORIES


Distance Measure	ent	NTS-342R6A	NTS-345R6A			
Distance Measurem	Reflectorless		600m			
	1 Prism		600m			
May Pango	3 Prism		ood condition 4.0km .0km			
Max. Range	Mini Prism		.ukm 800m			
	Sheet		.2km			
	. Reflectorless		ppm×D) mm			
Accuracy ISO 17123-	-4 Reflector		ppm×D) mm			
Reading	Reflector		1.999m; Minimum: 1mm			
			ng Mode: <0.3s; Repeat: <0.5s			
Measuring Time	ia a		• •			
Atmospheric Correct	ion		Correction			
Prism Constant		Auto (Correction			
Angle Measuremen		0 h = = look	- Facedian			
Measurement Meth		Absolute	e Encoding			
Diameter of the A Encoding Disk (Ho		7:	9mm			
Minimum Reading	,	01"/1	" Optional			
Accuracy ISO 1712	3-3	2"	5"			
Detection Method	3 3	Z Horizontal: Dua	_			
Telescope		HOTIZOTILAI: Dua	i Vertical: Duai			
Image			rect			
Length			52mm			
Effective Aperture			OTM: 47mm)			
Magnification Field of View			30 X			
		1	30'			
Resolving Power	D' 1		3"			
Minimum Focussing	Distance		1.3m			
Reticle Illumination		3 levels	Adjustable			
Automatic Compens	ator					
System			ric Sensor Compensation			
Working Range			±6′			
Accuracy			1"			
Sensitivity of Vial						
Plate Vial			/ 2mm			
Circular Vial		8′	/ 2mm			
Optical Plummet						
Image			rect			
Magnification		3 X				
Focusing Range		0.3m~∞				
Field of View		5°				
Laser plummet (opti	onal)	5 levels	adjustable			
Camera (Optional)						
Pixel		78	80000			
Focal length		10	6mm			
Field of view		12.5×1	1.7 degree			
Refresh rate		11 frames/s				
Deep of field		2m - ∞				
Digital zoom		1 X, 2 X, 3 X				
White balance		Automatic				
General						
Display		3.5 inches LCD, 320	× 240 dpi Touch Screen			
Display		backlight, con	trast adjustment			
Keyboard		Alphanumeric Keyboa	rd/ 30 keys with backlight			
EDM Trigger Key		Quick Measure Key located on side cover				
Laser pointer		Easy to find target				
Guide light (optional	1)	Indicates correct position fast and easy				
Bluetooth		Easier way to transfer data and connect with controller				
Communication		,				
SD card		Supr	portable			
Serial I/F Port		USB flash disk/ RS-232C/ USB Mini-B/ SD card/ BLUETOOTH				
On-board Battery		, 2020, 00	, , 3232.33111			
Power Supply		Rechargeable	e Lithium Battery			
Voltage		~	4 VDC			
Operating Time: Op	erating Period with	7.				
Single Angle and Mea		>8 hrs.	>25 hrs.			
30 senconds						
30 senconds Physical		1246\/	L216×W200×H350 mm			
30 senconds Physical Dimension	ton/)					
30 senconds Physical Dimension Weight(without bat	tery)		5.2Kg			
30 senconds Physical Dimension Weight(without bat IP Standard		!	5.2Kg IP54			
30 senconds Physical Dimension Weight(without bat IP Standard	tery) Internal Memory	98M, ready for	5.2Kg IP54 approx. 180,000 records			
30 senconds Physical Dimension Weight(without bat IP Standard Data Storage		98M, ready for USB Flash	5.2Kg IP54 approx. 180,000 records n disk 32GB ,			
30 senconds Physical Dimension Weight(without bat IP Standard Data Storage	Internal Memory External Memory	98M, ready for USB Flast SD Ca	5.2Kg IP54 approx. 180,000 records n disk 32GB , ard 16GB			
30 senconds Physical Dimension Weight(without bat IP Standard Data Storage	Internal Memory External Memory	98M, ready for USB Flast SD Ca	5.2Kg IP54 approx. 180,000 records n disk 32GB,			



Single Prism System



OPTIONAL ACCESSORIES









ISO 9001:2015



SOUTH Target your success

SOUTH SURVEYING & MAPPING TECHNOLOGY CO.,LTD

Add: 7/F, No.39 Si Cheng Road, Tian He IBD Guangzhou 510663, China (South Geoinformation Industrial Park)

Tel: +86-20-23380888
Fax: +86-20-85542136
E-mail: mail@southsurvey.com
export@southsurvey.com

impexp@southsurvey.com gnss@southsurvey.com http://www.southinstrument.com



NTS-345R6A

TOTAL STATION




KEY FEATURES

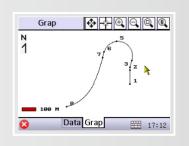


SOFTWARE INTERFACE



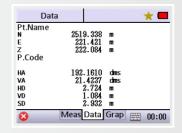
S OUTH		* 0			
Job	Meas	1	Angle		
Data	Station	2	Distance		
cogo	Collect	3	Coordinates		
Set	StakeOut				
Adjust	Road				
n n			FF 18:44		





Turning the complex professional job into graphical operation, intuitively and easily even for beginners.

Pt S.0	Э.				<u>†</u> (III
	Pt N	003		¥ L	ast
	R. Ht	1.000) m	I	lext
9	6.1035	dans H	IA	235.07	21 dms
Away	10.113	п Н	ID 📄	1.8	23 m
L&R	11.867	n Z		3.5	58 m
F/D	0.278	n [Save	N	leas
8	s.o.	Data	Grap		05:51





APPLICATIONS











Dam Measurement

For target within 500m, prisms are not required. The surveying work is easily finished

Shipbuilding Measurement

Large shipbuilding surveying and positioning

Tunnel Measurement Be able to observe measuring

point without prisms. Pointlayout becomes easier

PROGRAMS

Measure the corner and wall

surface by yourself without

setting the prism, the efficiency



is improved

















reliable.

4-probe Encoding

Concentrated ball bearing

Solve axis jam, more stable and



Compensation

Dual

Laser

Plummet

High resolution touch screen

easy to read under sun shine.

3.5 inch touch screen, translucence

and semireflective design, 320*240,



Bluetooth



Storage

Technologic

to save energy.



Double screen, operation on this

side, other side will close backlight

USB Interface











